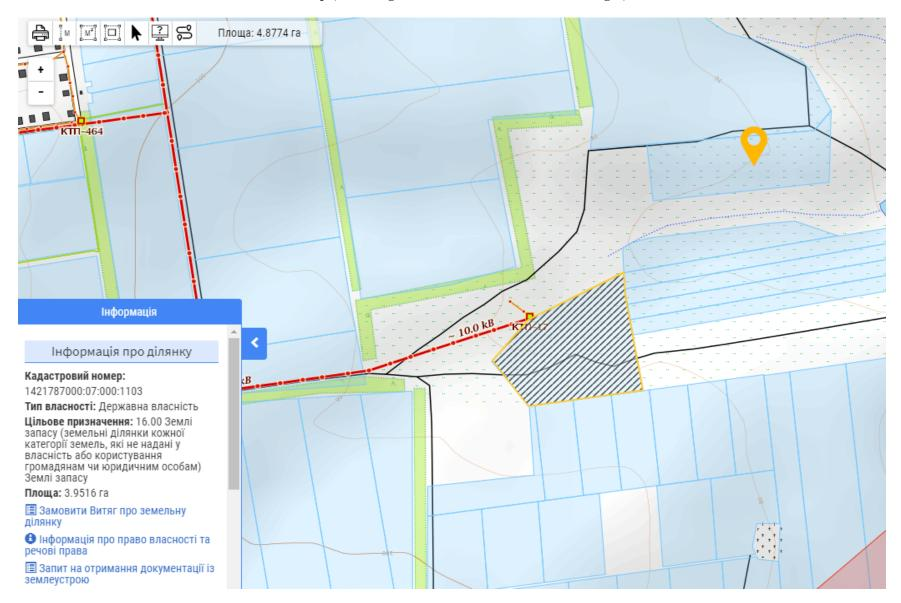
Investment Proposal: Greenfield

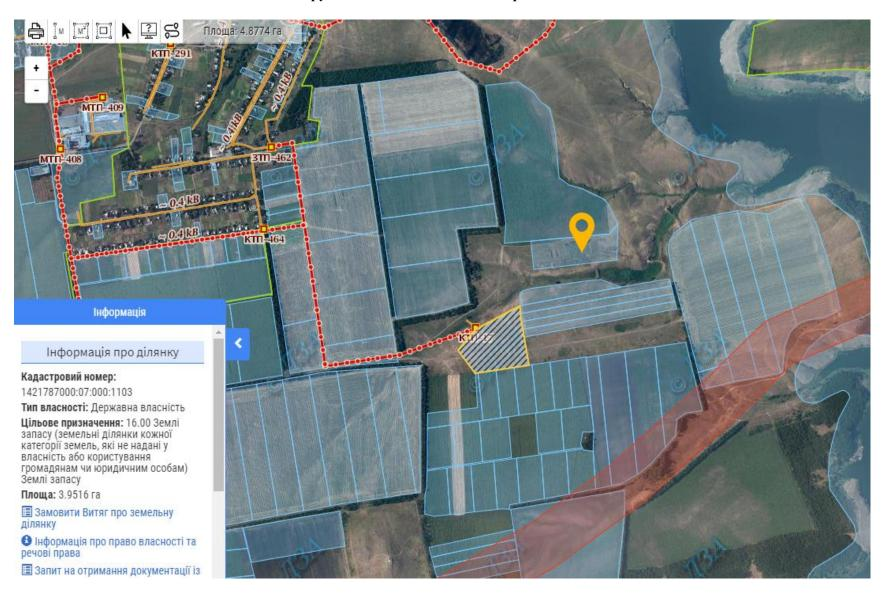
	Street name	_
Localization	District (in the city), locality	Mariupol district, Nikolske village
	Bisaree (in the eley), rocally	council
	Geographical values	1421787000:07:000:1102
Terrain qualities	Maximum allowable area (as a one plot) [ha]	4,8518
	Possibilities for development (brief	For agricultural commodity production
	description)	
Information of property	Approximate price of land (UAH/sq. m.)	2,96
	Owner (s)	Nikolske village council
	Availability of current concept design	-
	(Yes/No)	
	Zoning Type of ground on the plot (ha)	Sod eroded loamy and clay soils
Characteristics of land (plot)	Difference in ground level (m)	Sod eroded loarny and cray sons
	Land use in present	Land stock
	Impurity of subsoil waters (Yes/No)	-
	Level of subsoil waters (m)	_
	Have geological surveys of the plot been	-
	conducted Yes/No)	
	Risk of flooding or landslides (Yes/No)	No
	Underground obstacles (Yes/No)	No
	Ground and air obstacles (Yes/No)	No
	Ecological restrictions (Yes/No)	-
	Houses or other constructions on the plot	No
	(Yes/No)	
Transport arrangement	Road access to the plot (type and width of	Dirt road
	available road) Nearest motorway / national road (km)	2.2
	Sea and river ports within a radius of 200	2,3
	km	
	Railway road (km)	8,3
	Railway access road (km)	8,3
	Nearest regular airport (km)	-
	Nearest seaport (km)	22
Available infrastructure	Electrification (Yes/No)	Yes
	connection point (distance from the	-
	plot boundary) (m)	
	electrical voltage (kW)	10.0
	 permissible electrical capacity 	-
	Gas connection (Yes/No)	No
	 connection point (distance from the 	-
	plot boundary) (m)	
	• calorific value (MJ/Nm ³)	-
	• tube diameter (mm)	-
	Water supply (Yes/No)	No
	• connection point (distance from the	-
	plot boundary) (m)	
	• permissible output (cu m/24 g)	No
	Sewage disposal works (Yes/No) Telecommunications (Yes/No)	No No
	• connection point (distance from the	-
	plot boundary) (m)	
	procountary (iii)	

	Estimated cost of supply of utilities (indicate -	
	the cost of supplying the necessary	
	communications)	
Current state of	The land plot is offered for inclusion in the list of land plots, which sale of the lease right	
affairs (availability	will be put up for land auction	
of necessary		
permits, results of		
land use change,		
etc.)		
Possibilities of	-	
state support		
Possibilities of	-	
local support		
Other current	-	
comments		
The proposal was	Natalia Lezhaiska, Head of the Department of Land Resources and Rural Development	
prepared by	of Nikolske village council,	
	Tel. (06246) 2-01-42, E-mail: 04341614@mail.gov.ua	
Contact person	Natalia Lezhaiska, Head of the Department of Land Resources and Rural Development	
_	of Nikolske village council,	
	Tel. (06246) 2-01-42, E-mail: 04341614@mail.gov.ua	

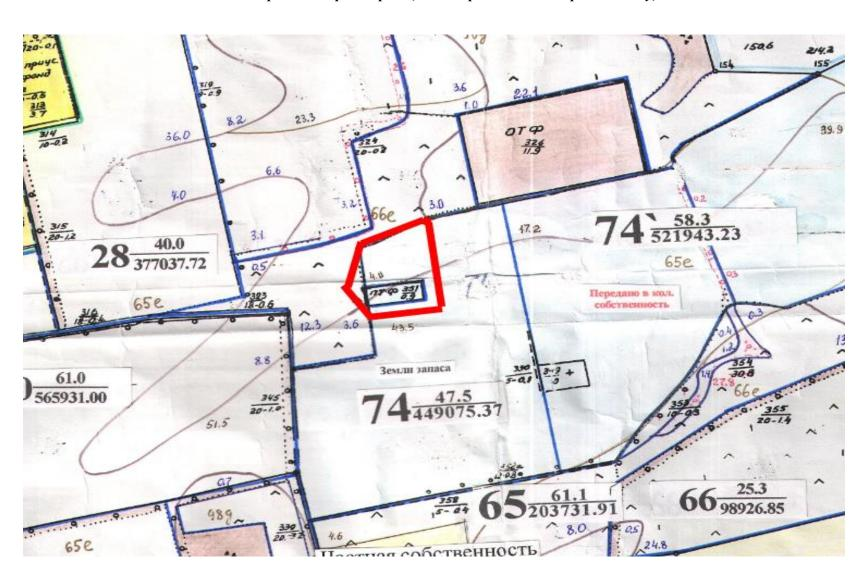
Site map (including site infrastructure and interchanges)



Copy from the Public cadastral map of Ukraine



Current plot development plan (detailed plan of the land plot territory)



Shots from height

