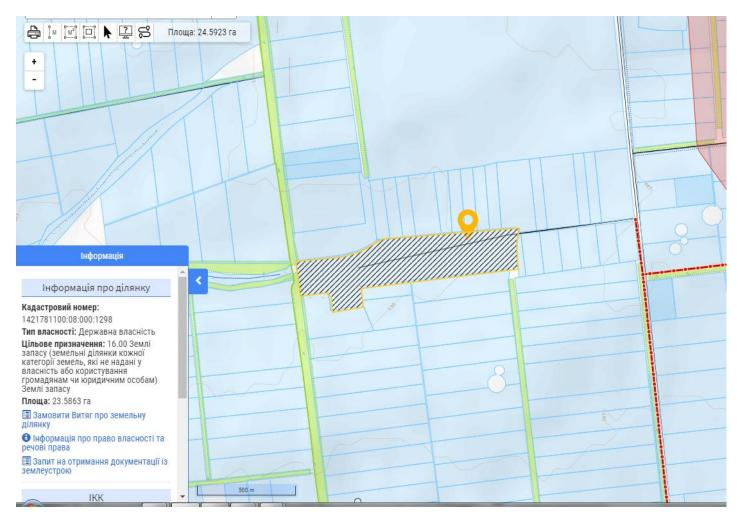
Investment Proposal: Greenfield

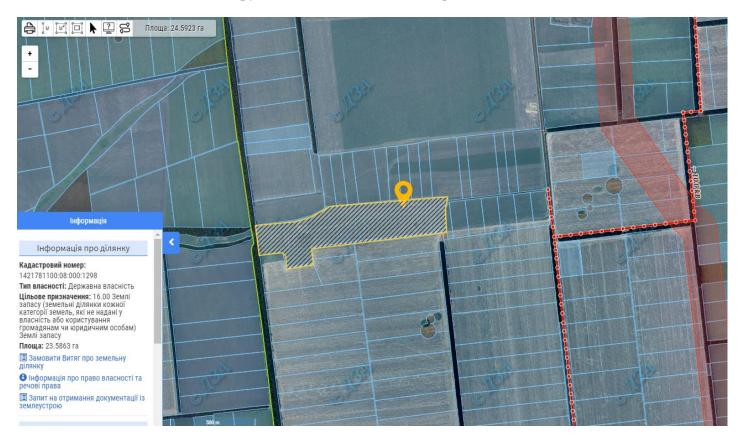
	Street name	-
Localization	District (in the city), locality	Mariupol district, Nikolske village council
	Geographical values	1421781100:08:000:1298
Terrain qualities	Maximum allowable area (as a one plot) [ha]	23,5863
	Possibilities for development (brief description)	For agricultural commodity production
Information of property	Approximate price of land (UAH/sq. m.)	2,96
	Owner (s)	Nikolske village council
	Availability of current concept design	-
	(Yes/No)	
	Zoning	-
Characteristics of land (plot)	Type of ground on the plot (ha)	Black soil, low-humus
	Difference in ground level (m)	-
	Land use in present	Land stock
	Impurity of subsoil waters (Yes/No)	-
	Level of subsoil waters (m)	-
	Have geological surveys of the plot been	-
	conducted Yes/No)	
	Risk of flooding or landslides (Yes/No)	No
	Underground obstacles (Yes/No) Ground and air obstacles (Yes/No)	No No
	Ecological restrictions (Yes/No) Houses or other constructions on the plot	- No
	(Yes/No)	NO
Transport arrangement	Road access to the plot (type and width of	dirt road,
	available road)	10 m
	Nearest motorway / national road (km)	2,45
	Sea and river ports within a radius of 200 km	
	Railway road (km)	26
	Railway access road (km)	26
	Nearest regular airport (km)	-
	Nearest seaport (km)	23,5
Available infrastructure	Electrification (Yes/No)	No
	• connection point (distance from the plot boundary) (m)	-
	• electrical voltage (kW)	-
	permissible electrical capacity	-
	Gas connection (Yes/No)	No
	• connection point (distance from the plot boundary) (m)	-
	• calorific value (MJ/Nm ³)	-
	• tube diameter (mm)	-
	Water supply (Yes/No)	No
	• connection point (distance from the	-
	plot boundary) (m)	
	• permissible output (cu m/24 g)	-
	Sewage disposal works (Yes/No)	No
	Telecommunications (Yes/No)	No
	• connection point (distance from the	-
	plot boundary) (m)	

r		
	Estimated cost of supply of utilities (indicate -	
	the cost of supplying the necessary	
	communications)	
Current state of	The land plot is offered for inclusion in the list of land plots, which sale of the lease right	
affairs (availability	will be put up for land auction	
of necessary		
permits, results of		
land use change,		
etc.)		
Possibilities of	-	
state support		
Possibilities of	-	
local support		
Other current	-	
comments		
The proposal was	Natalia Lezhaiska, Head of the Department of Land Resources and Rural Development	
prepared by	of Nikolske village council,	
	Tel. (06246) 2-01-42, E-mail: 04341614@mail.gov.ua	
Contact person	Natalia Lezhaiska, Head of the Department of Land Resources and Rural Development	
_	of Nikolske village council,	
	Tel. (06246) 2-01-42, E-mail: 04341614@mail.gov.ua	

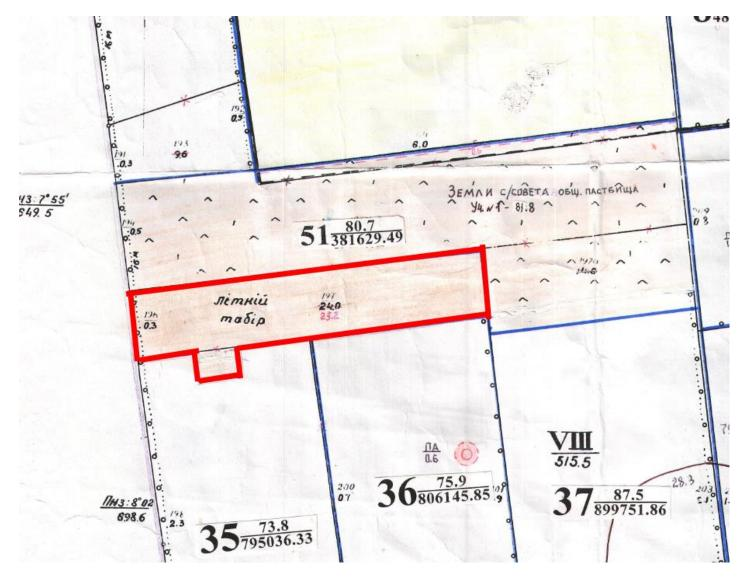
Site map (including site infrastructure and interchanges)



Copy from the Public cadastral map of Ukraine



Current plot development plan (detailed plan of the land plot territory)



Shots from height

